



THE EUROPEAN HF RADAR INVENTORY

Writing team:

Julien Mader¹, Anna Rubio¹, J.L. Asensio¹ Antonio Novellino², Marco Alba² Lorenzo Corgnati³, Carlo Mantovani³, Annalisa Griffa³, Patrick Gorringe⁴, Vicente Fernandez⁴

¹ AZTI Marine Research, Pasaia, Spain ² ETT, Genova, Italy

³ Institute of Marine Sciences, National Research Council of Italy, Pozzuolo di Lerici, Italy

⁴ EuroGOOS AIBL, Brussels, Belgium

Contributors:

Name	Institution	Country
Mando de Jong	Rijkswaterstaat	The Netherlands
Carlo Mantovani	CNR-ISMAR	Italy
Hezi Gildor	The Institute of Earth Sciences	Israel
Cariou Valérie	SHOM	France
Jochen Horstmann	Helmholtz-Zentrum Geesthacht	Germany
Silvia Piedracoba	University of Vigo	Spain
Carlo Brandini	Consorzio LaMMA - CNR	Italia
Anne-Claire Bennis	University of Caen	France
Julien Mader	AZTI, Euskalmet, Basque Government	Spain
Giuseppe Ciraolo	University of Palermo	Italy
Simone Cosoli	OGS	Italy
Daniel Conley	Plymouth University	United Kingdom
Michael Hartnett	National University of Ireland, Galway	Ireland
Kai Christensen	Norwegian Meteorological Institute	Norway
Vlado Dadic	Institute of Oceanography and Fisheries	Croatia
Enrique Álvarez	Puertos Del Estado	Spain
Branko Cermelj	National Institute of Biology	Slovenia
Bee Berx	Marine Scotland Science	United Kingdom
Aldo Drago	University of Malta	Malta
Pedro Montero	INTECMAR	Spain
Anna Konstantinidou	Hellenic Centre for Marine Research	Greece
Emma Reyes	SOCIB	Spain
Carlos Fernandes	Instituto Hidrografico	Portugal
Céline Quentin	MIO, AMU-CNRS-IRD-UTLN	France
Enrico Zambianchi	University of Naples Parthenope	Italy
Louis Marié	IFREMER	France
Carlos Barrera	PLOCAN	Spain
Thomas Helzel	HELZEL Messtechnik	Germany
Jorge Sanchez	Qualitas Remos	Spain
Mikko Lensu	Finnish Meteorological Institute	Finland
Yaron Toledo	Tel-Aviv University	Israel
Maja Jeromel	Slovenian Environment Agency	Slovenia

Publication date 15 Sep 2016 (Updated version 30 Jan 2017)

Please cite this document as: MADER J., RUBIO A., ASENSIO J.L, NOVELLINO A., ALBA M., CORGNATI L., MANTOVANI C., GRIFFA A., GORRINGE P., FERNANDEZ V. (2016) THE EUROPEAN HF RADAR INVENTORY. EUROGOOS PUBLICATIONS.





Foreword

The inventory of the different HF radar systems operating in Europe has been gathered thanks to the survey launched by the EuroGOOS HFR Task Team, in the framework of INCREASE and JERICO-NEXT projects. We are very grateful to all the people who kindly provided the information of their radar and related activities.

This publication summarizes the main results of the European HF radar survey. EuroGOOS HFR Task Team will keep it as living document to be updated each time new information concerning existing or future systems is made available. Please do not hesitate to contact jmader@azti.es if you detect any necessary update on the current contents.

Index

1	Intro	oduction	2
2	Ove	rview to the European HFR systems	3
	2.1	General view of EU HFR systems	3
	2.2	HFR systems operation and maintenance	6
	2.3	Existing data formats and QA/QC protocols	7
	2.4	HFR surface ocean current data sharing protocols	8
3	HFR	current data uses and users in Europe	9
4	Bibl	iography	13
5	Ack	nowledgments	14
AN	NEX [·]	1 – The HFR survey	15
AN	NEX	2 – Main characteristics of European HFRs	







1 Introduction

The accurate monitoring of ocean surface transport, which is inherently chaotic and depends on the details of the surface velocity field at several scales, is key for the effective integrated management of coastal areas, where many human activities concentrate. This has been the main driver for the growth of coastal observatories along the global ocean coasts.

Among the different measuring systems, coastal High Frequency Radar (HFR) is the unique technology that offers the means to map ocean surface currents over wide areas (reaching distances from the coast of over 200km) with high spatial (a few kms or higher) and temporal resolution (hourly or higher). Consequently, the European HFR systems are playing an increasing role in the overall operational oceanography marine services. Their inclusion into CMEMS is crucial to ensure the improved management of several related key issues as Marine Safety, Marine Resources, Coastal & Marine Environment, Weather, Climate & Seasonal Forecast.

The main potential of HFR resides in the fact that these systems can offer high temporal and spatial resolution current maps, matching the need for operational monitoring/forecasting of ocean transports and their applications to several Marine Strategy Framework Directive's (MSFD) objectives.

Around 400 HFR sites have been already installed worldwide, and used in a diverse range of applications (see Paduan and Washburn, 2013, and Roarty et al., 2016). In Europe, the number of HFR systems is growing with over 50 HFR sites currently deployed and a number in the planning stage.

In Europe, the use of HFR systems is growing with over 50 HFRs currently deployed and a number in the planning stage. In order to build an up-to-date inventory of operational HFR systems and operators the EuroGOOS HFR TaskTeam in close collaboration with the INCREASE and JERICO-Next projects, launched a European survey to diagnose the present status of different HFR systems available in Europe.

The survey consisted in 46 questions oriented to provide information on four areass:

- Contact people for each network or system
- Technical information on the network, number, names, locations, working parameters of the sites (including questions on maintenance procedures and experience of interference problems)
- Technical information about the data formats, sharing protocols and policies, QA/QC and processing
- Areas of application of the data and identified users (including specific questions related to data assimilation)

The survey was launched in June 17th and was set to the EuroGOOS HFR Task Team expert's mail-list, including JERICO-Next collaborators and other identified key actors. It was closed July 27th, gathering responses from 28 European institutions and information on more than 70 HFR systems.

The complete survey can be consulted in Annex 1.



JERIC®

HFRadar

EuroGOOS

The INCREASE EU HFR survey gathered information from 28 institutions, 23 of whose are operators of ongoing or past HFR networks. A total of 72 sites (conforming 28 networks) were listed from the survey results, 52 of those sites are ongoing (20 networks). Within the remaining sites there are 9 past installations (3 past networks) and 12 future installations (5 new networks). The information provided in the following describes several aspects of the ongoing and past HFR networks (N=23) and their corresponding sites (N=60). Although we believe this survey provides a very complete view of the HFR activity in Europe we are aware of some additional past HFR installations which were not listed here, because they were very short term or experimental installations or they have been not identified by the users of the survey (e.g. two HFRs were operated close to the Rhone river mouth, NW Mediterranean, at least from June 2006 to January 2007, see Schaeffer et al. 2011).

2.1 General view of EU HFR systems

Based on the responses provided, 92% (48) of the ongoing installations (52) are meant to be permanent. The remaining systems are temporary, with undefined dates of end of use. Figure 1 shows the location of the systems listed by the survey, with a graphical representation of the footprint areas for each antenna.

The distribution of the identified ongoing and past networks (N=23) amongst the ROOS areas is: 52% (12) in MONGOOS, 26% (6) in IBIROOS and 22% (5) in NOOS. In terms of number of sites MONGOOS is again the most densely populated, it contains 31 sites (52%). While IBIROOS and NOOS contain 17 sites (28%) and 12 sites (20%), respectively.

Figure 2 shows the evolution in time of the number of HFR systems in Europe, following the current inventory. The number of systems is growing with time and the plans show the increase to continue in the next year.

In addition to the general statistics presented here, a complete characterization of the existing systems has been performed, and it is presented in the corresponding tables of Annex 2. Most of the EU HFR networks are (or have been) operated for several years and are built of 2 sites, on average. The used systems range from very high frequency systems like the one in Ria de Vigo, working at frequencies of 46.5 MHz (thus providing horizontal resolution for total currents coarser than 200 m) to long range systems working at 4.5 MHz (providing horizontal resolution of 5 km) used in Spain or UK. They offer typically temporal resolution of 1 hour or less and variable spatial coverage depending on their working frequency (see Figure 1).



Task Team

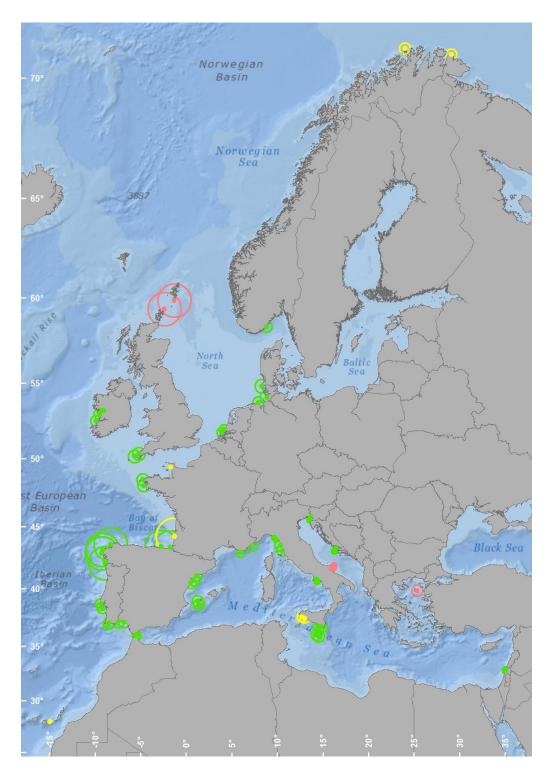
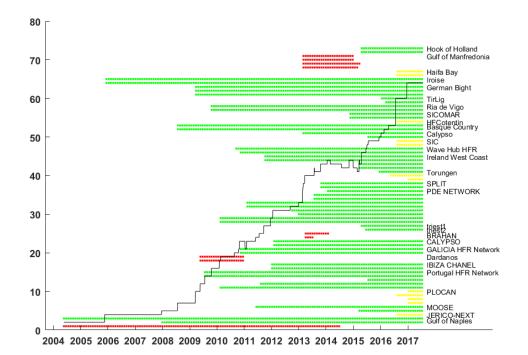


FIGURE 1: MAP WITH THE LOCATION OF THE 72 EU HFR SITES LISTED IN THE SURVEY, AND THEIR RADIAL COVERAGE (REPRESENTED BY THE CIRCLES SCALED TO TYPICAL RADIAL RANGE ASSOCIATED TO THE FREQUENCY OF OPERATION OF EACH OF THE SYSTEMS). GREEN: ONGOING; RED: PAST; YELLOW: FUTURE INSTALLATIONS.



ask Team

EuroGOOS

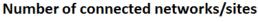
JERICO

FIGURE 2: EVOLUTION OF THE NUMBER OF EU HFR OPERATIONAL RADARS WITH TIME. THE BOLD BLACK LINE SHOWS THE NUMBER OF OPERATIONAL SYSTEMS PER YEAR (Y AXIS). THE TIMELINE OF THE EU SYSTEMS, FOLLOWING THE INVENTORY, IS PROVIDED BY THE DISCONTINUOUS LINES. PAST SYSTEMS ARE PLOTTED IN RED, FUTURE SYSTEMS IN YELLOW AND PRESENT SYSTEMS IN GREEN. THE NAME OF THE NETWORKS AS PROVIDED IN THE SURVEY IS GIVEN BESIDE THE CORRESPONDING SITES' TIMELINES.

Only 28 % of the systems are connected to European Data System - EMODnet Physics (Figure 3). Some of them through other national networks like Puertos del Estado and some other are also included in other National and International Networks like: MOOSE Network: www.moose-network.fr; GEO Global High Frequency Radar Network: http://marine.rutgers.edu/~hroarty/GEO/ESRI and IBERORed: www.iberoredhf.es.



EuroGOOS



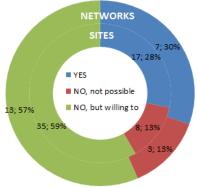


FIGURE 3: PERCENT OF NETWORKS AND SITES CONNECTED TO THE EUROPEAN DATA SYSTEM

The most interesting is that the majority of the institutions whose systems are not connected express the will to do it in the future. 35 new sites are potentially being added to the list of 17 sites already connected in the next months, provided the correct tools and needed guidance are produced.

2.2 HFR systems operation and maintenance

78 % of the EU HFRs (N=60) are being or have been operated using direction-finding (DF) and 20 % using beam-forming (BF) in a phased array. One system follows in the middle of these two categories, using DF on eight receiving antenna. The two main manufacturers identified are CODAR and WERA, HELZEL Messtechnik.

The systems are operated by different kind of institutions, from Academy to technological centers and meteorological agencies to governmental organizations. The frequency of in situ technical maintenance operations is variable. Most part of the systems (74%) are controlled in situ periodically (every 3-6 months or yearly). For 20% of the systems in-situ operations are sporadic; they are performed after changes at the antennae arrays, if technical issues appear or when possible. For several of the systems additional remote check is performed in a monthly basis or even daily.

The occurrence of interferences is also variable with around 30% of the systems experiencing interferences at some level. These are observed to reduce the range of the data and/or to reduce the signal to noise ratios (SNRs). In the cases where there is continuous interference, it is observed mostly in 13.5 MHz systems, during the afternoon. These interferences are skipped in some cases by changing the system operation bandwidth. Occasional interferences seem to be related to ambient noise at different times during the day or to the ionosphere effect during the evenings (and especially in summer time).





2.3 Existing data formats and QA/QC protocols

Data formats and QA/QC protocols in use by the EU HFR operators (N=23) are diverse (Figure 4). Most of the operators are using Manufacturer's data formats for radial data, although around a 26% of the systems are already using netcdf format for radials. In the case of total data the number of networks already using netcdf formats in addition to that of the manufacturer's is much higher (around 70%). Other include basically ASCII formats defined by the institution producing the data. NetCDF for radial data in use are those defined by RITMARE standards and proposed as standard for the EU network. In the case of NetCDF for total data, they follow different standards, with data files following CF-1.3, CF-1.4 and CF-1.6 conventions, ACDD, INSPIRE, Unidata Dataset Discovery v1.0 and or NOAA GNOME format compliant to NetCDF formats without compliance.

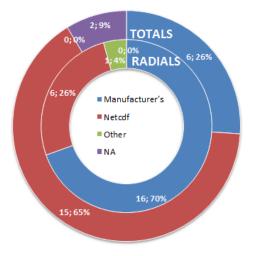


FIGURE 4: DATA FORMAT IN USE FOR RADIAL AND TOTAL DATA BY THE EU HFR OPERATORS (N=23).

Following the survey responses, represented in Figure 5, QA/QC are mostly applied jointly to both total and radial data (35%), but several operators also apply QA/QC at the three levels: total, radial and spectral (19%). Other choices exist, for instance applying QA/QC only at total or radial levels or those, including AdHoc QA/QC procedures (as indicated by one of the operators).



ask Team

EuroGOOS

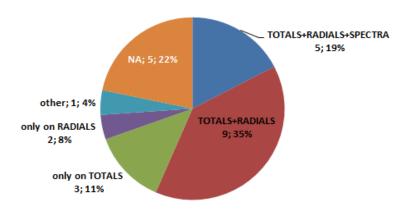


FIGURE 5: DATA LEVELS USED FOR QA/QC PROCEDURES BY THE EU HFR OPERATORS (N=23).

Most of the operators (N valid answers= 14) use the Least Square Method (>90%) to produce totals, but other methods like OMA (Kaplan & Lekien, 2007) are also quite extended (around 30% of the responses). The most common software used for combining radials into totals is the one provided by the manufacturers (in around 68% of the cases, N valid answers= 19) although other tools like the matlab HFR_toolbox (26%) and specific software developed by the operators (19%) are used in other cases in addition or as alternative to manufacturer's software.

2.4 HFR surface ocean current data sharing protocols

The most part of the networks (70%) are applying an open data policy with no restrictions of use (Figure 6). From those, 14 operators are providing free and open data under no specific licensing. Two networks, operated by CNR-ISMAR, are offering their Attribution data under Creative Commons 4.0 International License (see http://creativecommons.org/licenses/by/4.0). The remaining 30% of the data are not all fully restricted. For some networks there is free access to the data depending on the final user (for instance, data is open for academic use or), or the resolution of the product (so only high resolution products are restricted and only available upon request). Other data are only available upon request and in one case data are restricted but near-real time visualization and validation of the current maps are available at the institution web.

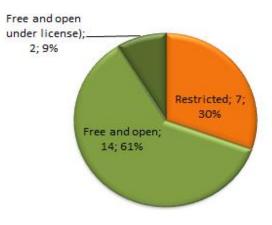


FIGURE 6: DATA POLICY (N=23)



EuroGOOS European Global Ocea Observing System

Concerning the online availability of the data from the listed networks, while the 75% of the real time data are online, only the 51% of the historical data are (Figure 7). The most used protocol to put the data online is the THREDDs, although other possibilities coexist (e.g. using WMS-Web Map Service through the operator webpage, or other protocols like ftp; Some data are available through the institutions' data server or portals).

JERICO



Are your data available online?

3 HFR current data uses and users in Europe

As revealed by the increasing literature in Europe concerning HFR reflects ongoing efforts towards the applications in different sectors: oils spill management (Abascal et al. 2009; Bellomo et al., 2016), marine litter (Basurko et al. 2016), search and rescue (Orfila et al. 2015, Solabarrieta et al. 2016) and data assimilation (e.g. Marmain et al, 2014; Barth et al. 2008, 2011; Iermano et al., 2016; Stanev et al. 2015).

Following the information gathered from the HFR networks participating in the INCREASE survey, several additional applications of HFR data to different sectors in Europe are in progress and there is a number of well-established users (Figure 8). 20 of 23 operators chose at least one option between the listed users of their data among different activity sectors. The most popular identified user is the Academia, followed by European or National Maritime Safety Agencies and Weather Services. Some specific users were by Spanish operators: the Spanish Maritime Safety Agency SASEMAR and Ports Authorities through Puertos del Estado networks.

FIGURE 7: DATA AVAILABILITY AND DATA SHARING PROTOCOLS (N=23)



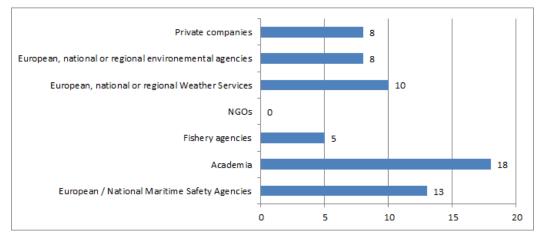


FIGURE 8: EU HFR IDENTIFIED USERS. FROM THE 23 NETWORKS 20 CHOSE AT LEAST ONE OPTION. MULTIPLE CHOICE WAS ENABLED, SO MORE THAN ONE USER COULD BE IDENTIFIED BY THE SAME OPERATOR.

More information on current HFR applications was collected through multiple choice questions related with five activity sectors: Marine Safety, Marine Resources, Coastal and marine environment, Weather, Climate and Seasonal Forecast and Research (Figure 9). It was asked to the survey contributors to mark only applications that were actually exploited by identified users.

The most popular sector of application of EH HFR data is the Marine Safety. 14 of 23 operators identified at least one category within this sector, being the applications for oil spill response and search and rescue operations the most frequent. Among the specifications provided by the operators some applications consist of both HFR and a 3D hydrodynamic modeling (The currents measured by the HFR will be assimilated into the 3D model to provide the best forecast) but also on the indirect use of data by users (coastal guards, offshore plant and ship routing) that use both radar and model data entries, delivered in the form of reports and bulletins. In the Basque Country HFR data were used recently to update the Basque Country Contingency Plan, in the design of characteristic current scenarios. Finally the data from several of Puertos del Estado systems are directly distributed to Spanish MArine Safety agency to Search and Rescue operations SASEMAR.

Regarding Marine Resources much less applications are identified, only 7 of 23 operators identified applications in this section in the categories of Fishery research (one specific example concerning the applications of larval transport and distribution for the sustainable fishing of bluefin tuna was provided), ecosystem based approach and renewable energies.



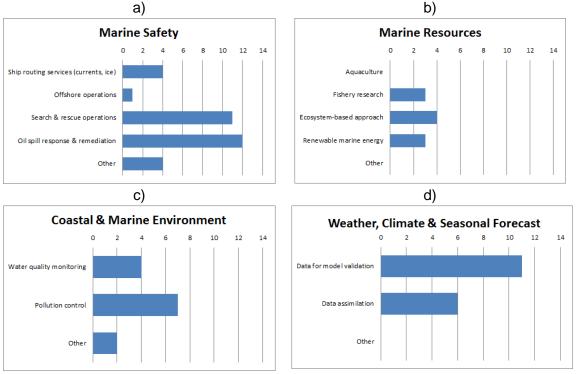


FIGURE 9: EU HFR APPLICATIONS WITHIN FOUR ACTIVITY SECTORS: A) MARINE SAFETY, B) MARINE RESOURCES, C) COASTAL AND MARINE ENVIRONMENT AND D) WEATHER AND CLIMATE FORECAST. FROM 23 OPERATORS 14,7, 11 AND 12 CHOSE AT LEAST ONE OF THE AVAILABLE OPTIONS FOR A), B), C) AND D), RESPECTIVELY. MULTIPLE CHOICE WAS ENABLED, SO MORE THAN ONE APPLICATION WITHIN THE SAME OR DIFFERENT SECTORS COULD BE IDENTIFIED BY THE SAME OPERATOR.

In addition to water quality monitoring and pollutions control other two applications in the sector of Coastal and Marine Environment were identified: Leisure activities (sail and swimming competitions) and indirect use of data for estimating marine litter concentrations that may be accumulated by local hydrodynamic conditions (for Universities and National/Regional Environmental Agencies). 11 of 23 operators identified at least one application in this field, being the use of HFR data for pollution control de most popular.

In the field of weather forecast almost all of those operators that identified at least one application in this sector (12 of 23) were referring to the use of data for model validation and half of them to the use of the data for data assimilation.

Finally, concerning HFR related research, the most popular research lines are those related to Lagrangian approaches to surface transport and connectivity, the research on data assimilation and small scale and mesoscale ocean processes (figure 10). The most part of the categories presented are related with HFR surface current data, one user added an additional research lines related with the spatial wave measurements for research and marine renewable energy application.



Task Team

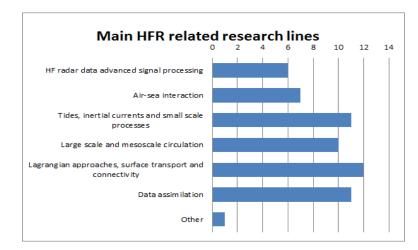


FIGURE 10: HFR RELATED RESEARCH LINES LISTED BY EU OPERATORS CONTRIBUTING TO THE SURVEY. FROM 23 OPERATORS 15 CHOSE AT LEAST ONE OF THE AVAILABLE OPTIONS. MULTIPLE CHOICE WAS ENABLED, SO MORE THAN ONE APPLICATION WITHIN THE SAME OR DIFFERENT SECTORS COULD BE IDENTIFIED BY THE SAME OPERATOR.



4 Bibliography

EuroGOOS

JERICG

HFRadar

- Abascal A.J., Castanedo, S., Medina, R., Losada, I.J., Alvarez-Fanjul. E. 2009. Application of HF radar currents to oil spill modelling. Mar Pollut Bull. 58(2):238-48. doi: 10.1016/j.marpolbul.2008.09.020
- Barth A, Alvera-Azcárate, A., Beckers, JM., Staneva, J., Stanev, E.V., Schulz-Stellenfleth, J., 2011. Correcting surface winds by assimilating HFR surface currents in the German Bight, Oc Dyn, 2011, 61, 5, 599;
- Barth, A., A. Alvera-Azcárate, and R. H. Weisberg, 2008, Assimilation of high-frequency radar currents in a nested model of the West Florida Shelf, J. Geophys. Res., 113, C08033, doi:10.1029/2007JC004585.
- Basurko O.C., Gorka Gabiña, Marga Andrés, Anna Rubio, Ainhize Uriarte, Iñigo Krug, Fishing for floating marine litter in SE Bay of Biscay: Review and feasibility study, Marine Policy, Volume 61, November 2015, Pages 103-112, ISSN 0308-597X, http://dx.doi.org/10.1016/j.marpol.2015.07.010.
- Bellomo L., Griffa, A., Cosoli,S., Falco P.,. Gerin,R, Iermano,I., Kalampokis,A., Kokkini, Z., Lana, A., Magaldi,M. G., Mamoutos,I., Mantovani, C., Marmain,J., E. Potiris, J. M. Sayol, Y. Barbin, M. Berta, M. Borghini, A. Bussani, L. Corgnati, Q. Dagneaux, J. Gaggelli, P. Guterman, D. Mallarino, A. Mazzoldi, A. Molcard, A. Orfila, P.-M. Poulain, C. Quentin, J. Tintoré, M. Uttieri, A. Vetrano, E. Zambianchi, V. Zervakis. "Toward an integrated HF radar network in the Mediterranean Sea to improve search and rescue and oil spill response: the TOSCA project experience". Journal of Operational Oceanography vol.8 (2), pp. 95–107, (2015). Doi: 10.1080/1755876X.2015.1087184
- lermano. 2016. Impacts of a 4-dimensional variational data assimilation in a coastal ocean model of southern Tyrrhenian Sea. J Mar. Sys. 154: 157-171;
- Marmain, J., A. Molcard, P. Forget, and A. Barth. 2014, Assimilation of HF radar surface currents to optimize forcing in the North Western Mediterranean sea, Nonlinear Process. Geophys., 21, 659–675, doi:10.5194/npg-21-659-2014.
- Orfila, A.; Molcard, A.; Sayol, J.M.; Marmain, J.; Bellomo, L.; Quentin, C.; Barbin, Y. 2015. Empirical Forecasting of HF-Radar Velocity Using Genetic Algorithms, Geoscience and Remote Sensing, IEEE Transactions on , vol.53, no.5, pp.2875-2886, doi: 10.1109/TGRS.2014.2366294.Paduan. and Shulman (2004), HFR data assimilation in the Monterey Bay area, J. Geophys. Res., 109, C07S09
- Paduan and Washburn, 2013. High-Frequency Radar Observations of Ocean Surface Currents. Annual Review of Marine Science, Vol 5.
- Roarty, H., L. Hazard, and E. A. Fanjul (2016), Growing network of radar systems monitors ocean surface currents, Eos, 97, doi:10.1029/2016EO049243. Published on 5 April 2016
- Solabarrieta, L., Frolov, S., Cook, M., Paduan, J., Rubio, A., González, M., Mader, J., Charria, G., 2016. Skill assessment of HF radar-derived products for lagrangian simulations in the Bay of Biscay. J. Atmos. Oceanic Technol., 0, doi: 10.1175/JTECH-D-16-0045.1.
- Stanev 2015. Blending Surface Currents from HFR Observations and Numerical Modeling: Tidal Hindcasts and Forecasts, J Atm Oc Tech, 2015, 32, 2, 256





5 Acknowledgments

This work has been partially supported by JERICO_NEXT (Joint European Research Infrastructure network for Coastal Observatory – Novel European eXpertise for coastal observaTories, H2020 Contract#654410), INCREASE (Innovation and Networking for the integration of Coastal Radars into EuropeAn marine Services - CMEMS SE 2016) projects and the European Marine Observations and Data Network - EMODnet Physics (MARE/2012/10 Lot 6 Physics – SI2.656795). The work of A. Rubio and J. Mader was also supported by the Directorate of Emergency Attention and Meteorology of the Basque Government. The work of CNR-ISMAR was also partially supported by the Italian Flagship project RITMARE. We are very grateful to all the people who kindly provided the information about their radar and related activities.

ANNEX 1 – The HFR survey

PAGE 1 - INTRODUCTION	PAGES 2-3 CONTACT INFORMATION	PAGES 4-7 HFR NETWORK SIT
HFRadar Tak Team	HFRadar Task Team	HFRadar Task Team
European HF Radar Inventory	European HF Radar Inventory	European HF Radar Inventory
Welcome to the European HF Radar Inventory Survey	General Information	Information of the Networks: Site N. 1
Dear colleague, We really appreciate your help. This 15 minutes survey will help us recruiting and keeping the information about the different HF radar systems available in Europe. This is an initiative in the framework of the EuroGOOS HFR Task Team, the JERICO- Next and the INCREASE CMEMs projects. This survey will be available until the 30 of June 2016. Please, try to fulfill all the information before the deadine. If you need to add or change some information, you can access any time the survey before the deadline. Clicking the end button will close the survey and send the information to the data base. You still will be able to access and change the information to send it again, if you access the survey from the same computer. If you have any questions about the information to fulfil, please, write us an email to the next address.	Complete the contact information relative to the Observing Network. * 1. Contact person Nume Institution Institution Address Country Country Ernal Address Phone Number	This page includes all technical information specific to the different sites of your networks. You can to 10 sites if necessary. * 4. Site name * 5. Name of the network * 6. Latitude (decimal format) * 7. Latitude (decimal format)
Jiasensio@azt.es We want to thank you in advance for your time. We will share with you the detailed description of the existing HF Radar network	2. Owner or responsible for the network (if different from previous) Name Institution Adoms Adoms Country Email Adoms Phone Number	* 7. Longitude (decimal format) 8. Manufacturer



PAGES 4-7 HFR NETWORK SITES	PAGES 4-7 HFR NETWORK SITES	PAGES 4-7 HFR NETWORK SITES (u 10 sites)
9. System type	* 17. End date of use or ongoing	21. Which is the frequency of the antenna patterns calibration (APM
Direction Finding	O Ongoing	campaigns?
Phased Array	Ended (Please enter the end date in DD/MM/YYYY format)	Bi-yearly
Other (please specify)		O Yearly
		Other (please specify)
	* 18. "Permanent" or temporary installation	
10. Resolution of radial data: Angular resolution (in degrees)	Permanent installation	
	Temporary installation	* 22. Do you need to add another site to the network?
		⊖ YES
11. Resolution of radial data: Range cell resolution (in meters)	* 19. Is this HF radar site subjet to regular interference?	ои ()
) never	
	occasionaly	
12. Resolution of radial data: Temporal resolution (in minutes)	periodically	
	always	
	Other	
13. Spatial resolution of total velocity grid (in meters)	If you answered occasionally, periodicalle or always, specify please, in which bandwith.	
	If Other, should be explained here foo.	
14. Transmit frequency (in MHz)		
	20. Which is the periodicity of system maintenance?	
45 Teacard Devident (c. 141-)	Bi-yearly	
15. Transmit Bandwidth (in KHz)	Vearly	
	Other (please specify)	
16. Start date of use		
DD MM YYYY Date / Time // //		

16



PAGES 8-11 DATA TECHNICAL INFORMATION

PAGES 8-11 DATA TECHNICAL INFORMATION

PAGES 8-11 DATA TECHNICAL INFORMATION

HFRadar Tax Toam	Manufacturer's Netodf, please specify compliances with conventions (CF conventions, INSIPRE directive) in the text box below Other, please specify in the text box below Additional information	Least Space algorithm OMA Other (please specify)
European HF Radar Inventory		201. Which software do you use to combine radials?
Technical information of the data	* 197. Real time QA/QC	MATLAB HFR_toolbox
	Basic QA/QC based on manufacturer's recommendations	Other (please specify)
	Advanced QA/QC based on other parameters	
194. Data availability		
Free and open		* 202. Are your real time data online?
Restricted. Please, specify in the text box below.		○ No
Licensed (e.g. Creative Commons Attribution). Please, specify in the text box below. We invite you to insert, if possible, the link to the license.	* 198. Delayed mode QA/QC	Yes, using a threads data server
Additional information	Basic QA/QC based on manufacturer's recommendations	Yes, in other way.
Pediation in Energy Constants	Advanced QA/QC based on other parameters	
		* 203. Are your historical data online?
195. Data formats available for radial data	100 At what level are OA/OC areas duras applied?	O No
Manufacturer's	199. At what level are QA/QC procedures applied?	Yes, using a thredds data server
Netcaff	Total data	Ves, in other way.
Netcoff following current HFR EuroGOOS TT - EMODnet standards	Radial data	
Other (please specify)	Spectral data Other (please specify)	204. Data portal



PAGES 8-11 DATA TECHNICAL INFORMATION

PAGES 8-12 DATA TECHNICAL INFORMATION

PAGES 13-15 APLICATIONS

205. Connected to European Data System	* 209. Previous works have been performed on DA with your data? Are	
No. Not currently possible.	there plans to use them for DA in the future ?	
No. But open to be: Should be contacted for receiving guidance.	No	HFRadar 🙈 EuroGOOS CJERICo
Yes (please, specify)	Ves (please, specify)	Task Team European Global Ocean Observing System
		European HF Radar Inventory
206. Please indicate the ROOS area in which your network operates	210. What data are being used for data assimilation?	
Mongoos	Radials	Application area(s)
IBIROOS	○ Totais	
NOOS	Other (please specify)	This information refers to all the observing systems previously described.
BOOS		211. Identified Users (multiple choice enabled)
207 Disses list advected and other and ideal is welling (deleved line		
207. Please list advanced products provided in real time / delayed time		European / National Mantime Safety Agencies Academia
(gap-filled data, short term predicttion, etc.)		Fishery agencies
		NGOs
		European, national or regional Weather Services
208. Data assimilation- Are your HFR data being assimilated in		European, national or regional environemental agencies
operational models?		Private companies
		You can add any relevant information here
No		
Ves, by my institute Ves, by other institute (please specify)		
D Lea's n/a nues imenent (means shern).		



PAGES 13-15 APLICATIONS	PAGES 13-15 APLICATIONS	PAGE 16 CLOSING INFORMATIC
212. Marine safety	215. Weather, Climate & Seasonal Forecast	
(please mark only if there are existing users)	(please mark only if there are existing users)	
Ship routing services (currents, ice)	Data for boundary condityions	HFRadar Task Team
Offshore operations	Data for model validation	Task Team 😻 European Global Ocean 😺 🖬 🕅
Search & rescue operations	Data assimilation	
Oil spill response & remediation	Other (please specify)	
Other (please specify)		European HF Radar Inventory
		Thank you!
	216. Research	
213. Marine resources	HF radar data advanced signal processing	
(please mark only if there are existing users)	Air-sea interaction	Thank you for your time. This will help us improving the information about the existing European H Network.
Aquaculture	Tides, inertial currents and small scale processes	
Fishery research	Large scale and mesoscale circulation	If you need to edit or change some information, you can access any time the survey before the de Clicking the end button will close the survey and send the information to the data base. You still w
Ecosystem-based approach	Lagrangian approaches, surface transport and connectivity	to access and change the information to send it again, if you access the survey from the same co
Renewable marine energy	Data assimilation	Also, you can navigate back right now to modify the information if necessary.
Other (please specify)	Other research lines, please specify:	
		217. Please, use this space to add any final comment
214. Coastal & Marine Environment		
(please mark only if there are existing users)		
Water quality monitoring		
Pollution control		
Other (please specify)		



ANNEX 2 – Main characteristics of European HFRs

TABLE A1-1. MAIN CHARACTERISTICS OF THE EU HFR NETWORKS. WERA*= WERA, HELZEL MESSTECHNIK; DF= DIRECTION FINDING; PA= PHASED ARRAY.

HFR NETWORK	Hook of	Holland	Germ	an Bight	:		Gulf of Naple	es	TirL	ig		Gulf of	Manfredon	ia	SICO	OMAR	Caly	/pso	Joe Doe	CALYPS	0	SPL	.IT
COUNTRY	THE NETH	IERLANDS	GER	MANY					ITALY										SLOVENIA	MALT	A	CRO	ATIA
OPERATOR	Rijkswa	terstaat	Helmhol Gee	ltz-Zentro sthacht	um		University of Na	ples			(CNR-ISM	٩R		Consorzio L	.aMMA - CNR	Univer Pale	'	National Institute of Biology	Univers of Mali	.,	Institute of Oceanography and Fisheries	
Numbser of SITES	2	2		3			3		2		4					2	2	2	1	2		2	
Name of sites	Ter Heijde	Ouddorp	Wangerooge	Büsum	Sylt	Portici	Castellammare di Stabia	Sorrento	MONT	TINO	VIES	PUGN	MATT	MANF	Livorno Accademia	Marina di San Vincenzo	POZZ	MRAG	Piran 1	Barkat S	opu	Razanj	Stončica
Sites lat , lon	52,03	51,82	53,79	54,12	54,82	40,81	40,69	40,63	44,15	44,03	41,89	41,78	41,73	41,62	43,53	43,10	36,71	36,78	45,53	35,88 3	6,06	43,32	43,07
coordinates	4,17	3,88	7,92	8,86	8,28	14,34	14,46	14,34	9,65	9,85	16,18	16,19	16,12	15,93	10,31	10,54	14,83	14,55	13,57	14,56 1	4,31	16,41	16,25
Date of 1st deployment	01/10/2015		01/10/2015 30/08/2009			01/11/2004 and 01/06/2008 11/01/2004		20/06/2016 and 01/08/2016		08/05/2013 08/			08/08/2013	3 20/04/2015		ar	14/08/2013 and 01 15/12/2015		01/07/20	012	01/04,	/2014	
Status	Ong	oing	On	ngoing		Ongoing		Ended on 06/01/2015	Ongo	Ongoing Ended on 13/06/2015			Ended on 06/09/2015	Ended on 06/08/2015	Ongoing		Ong	oing	Ongoing	Ongoir	g	Ong	bing
Permanent installation?	ye	es	,	yes		yes			no		no no			yes		ye	es	yes	yes		ye	25	
Manufacturer	WE	RA*	W	'ERA*		CODAR			CODAR CODAR			CODAR	CODAR			COL	DAR				WE	RA*	
Type of radar	P	A		PA		DF			DF DF				DF)F	PA	DF		P	A		
Temporal resolution (minutes)				20		60			60	60			60		60		6	60				3	0
Spatial resolution of total velocity grid (m)				1000			150	1500			1500		3000		30	000				50	00		
Tansmit Fequency (MHz)	16	5,1	13,5	10,8	10,8		24,6	25,2	26,2	75	24,53		26,275		13,5		13	3,5	25	13,5		26,275	
Tansmit Bandwidth (KHz)	15	50	100	100	100		150		15	0			150		1	100	10	00	150	49,6		15	0



TABLE A1-1. MAIN CHARACTERISTICS OF THE EU HFR NETWORKS. WERA*= WERA, HELZEL MESSTECHNIK; DF= DIRECTION FINDING; PA= PHASED ARRAY(cont.)

HFR NETWORK	IBIZA (HANEL	DELT	TA DEL EBR	0	ESTR	ECHO DE O	GIBRALTAR	GOLFO DE CÁDIZ		GALIC	IA		Ria de	Vigo	Basque Co	ountry			National HF	Network			
COUNTRY								SI	PAIN									PORTUGAL						
OPERATOR	SO	CIB					Puertos de	el Estado	IN				INTECMAR University of Vigo			' A7TI		Instituto Hidrografico						
Numbser of SITES		2		3			3		1		2		2		2	2				5				
Name of sites	FORM	GALF	SALOU	ALFACADA	VINAROZ	CEUTA	PUNTA CARNERO	TARIFA	MAZAGÓN	SILLEIRO	FISTERRA	Vilán	Prior	Ria de Vigo	SUBR	Matxitxako	Higer	São Julião	Espichel	Sagres	Alfanzina	Vila real de Santo		
Sites lat , lon	38,67	38,95	41,06	40,67	40,46	35,90	36,08	36,00	37,13	42,10	42,88	43,16	43,57	42,20	42,25	43,45	43,38	38,67	38,41	36,99	37,08	37,18		
coordinates	1,39	1,22	1,17	0,83	0,48	-5,31	-5,43	-5,61	-6,83	-8,90	-9,27	-9,21	-8,31	-8,80	-8,86	-2,75	-1,78	-9,33	-9,21	-8,55	-8,44	-7,44		
Date of 1st deployment	01/06/2012 01/07/201		01/07/2014	07/01/	/2014	15/07/2011 21/02/20		21/02/2013	11/06/2013	15/07/2010		13/04/2011		01/04/2010		01/01/2009		01/01	/2010	01/01/2016	01/01/2012	01/08/2010		
Status	Ong	oing		Ongoing			Ongoii	ng	Ongoing	Ongoing			Ongoing Ongoi		oing	Ongoing		Ongoing						
Permanent installation?	У	es		yes			yes		yes	У	yes		yes		yes					yes				
Manufacturer	COI	DAR		CODAR			CODA	R	CODAR	CODAR		CODAR		CODAR CODAR		R	CODAR							
Type of radar	0	DF		DF			DF		DF		DF	DF		DF		DF		DF						
Temporal resolution (minutes)	e	50		60			60		60		60	e	60 30		60		60							
Spatial resolution of total velocity grid (m)	30	000		3000			1000	I	1500	6000	5000	6000		18	37	5000)	14	00		1500			
Tansmit Fequency (MHz)	13	3,5	13,5	13,5	13,5	26,275	26,275	26,275	13,5	4,	463	4,4	463	46,5	46,8	4,52	5	12,43	12,923	1	3,5	12,4698		
Tansmit Bandwidth (KHz)	90,	069	90	90	90	150	150	150	100		50	29,4	29	800,2	800	40		80,878	69,849	80,	878	99,259		



HFR NETWORK	MOOSE HF radar Iroise		Torungen	Wave Hub HF Radar BRAHAN					l West Co	bast_Ra	adars								
COUNTRY		FRANC	Œ		NORWAY	UK					IRELAND								
OPERATOR	MIO, AMU-CI	MIO, AMU-CNRS-IRD-UTLN SHOM		SHOM		SHOM		SHOM		SHOM		Plymout	th University	Marine Scot	National University of Ireland				
Numbser of SITES		2		2	Institute 1		2		2										
Name of sites	ANTARES	DYFAMED	Pointe de Garchine	Pointe de Brézellec	Torungen	Pendeen	Perranporth	SUMB	NRON	Mutton Island	Spiddle	Inish Oirr	Loop Head						
Sites lat , lon	42,95	43,50	48,50	48,07	58,40	50,16	50,34	59,85	59,39	53,25	53,24	53,06	52,56						
coordinates	6,00	7,25	-4,78	-4,66	8,79	-5,67	-5,18	-1,28	-2,38	9,05	9,30	9,52	9,92						
Date of 1st deployment	15/11/2011	01/09/2015	01/05	01/05/2006			/2011 and 04/2011	01/09/2013		01/03/2012		01/09/2015							
Status	Ongoing	Ongoing	Ong	Ongoing		O	ngoing	Ended on Ended on 09/08/2014 09/01/2014		Ongoing									
Permanent installation?	yes	yes	y	yes			no		0	yes									
Manufacturer	WERA*	CODAR	WE	RA	CODAR	WERA*		COI	DAR	CODAR									
Type of radar	DF on 8 receiving antenna	DF	Р	A	DF		PA	DF		DF									
Temporal resolution (minutes)	60	90	1	.0	60		60	6	0	60									
Spatial resolution of total velocity grid (m)	3000	0	20	000			1000	5000		300		20	00						
(III) Tansmit Fequency (MHz)	16,175	13,45	12	2,4	13,5		12	4	,5	2	5	13	3,5						
Tansmit Bandwidth (KHz)	50	50	10	100		350	350 375		ō,8	500		49	9,6						

TABLE A1-1. MAIN CHARACTERISTICS OF THE EU HFR NETWORKS. WERA*= WERA, HELZEL MESSTECHNIK; DF= DIRECTION FINDING; PA= PHASED ARRAY (cont.)