# EMSO ERIC

Development of a pan-European Distributed RI.

Enhancing collaboration modes with EuroGOOS

### **OBSERVING THE OCEAN TO SAVE THE EARTH**

Juanjo Dañobeitia

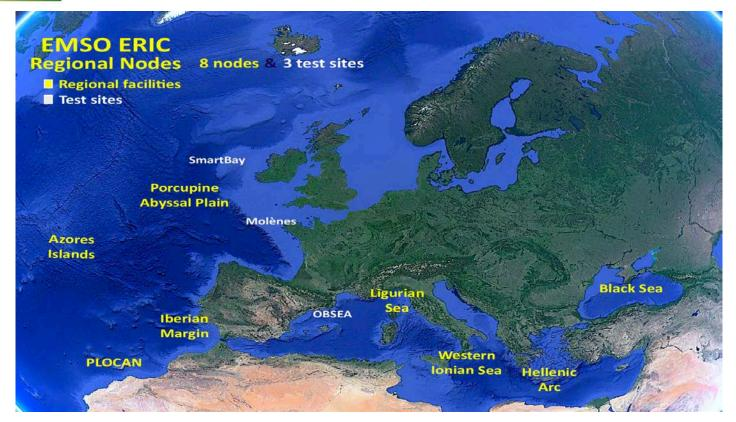
and EMSO ERIC CMO Team cmo@emso-eu.org



**EuroGOOS General Assembly** 

24<sup>th</sup> May, 2018 – Brussels





EMSO ERIC aims to promote excellent science through the coordination of a distributed infrastructure of Deep Sea observatories serving marine scientist, marine technology engineers, policy makers, industry and the general public.



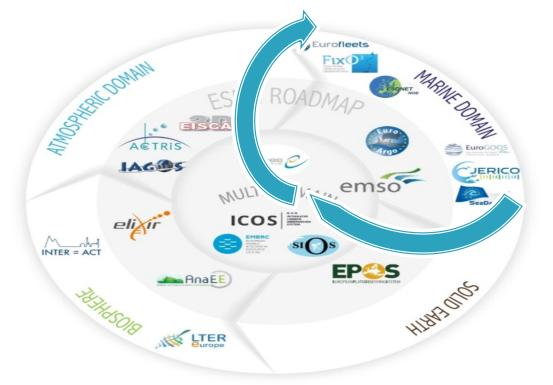
### DISTRIBUTED ORGANISATION MODE



EMSO ERIC provides harmonized integration, operation and development of Regional Facilities



It will increase visibility, capacity and research, supported by a distributed strategy, offering integrated services to a broad range of users



Landscape of the European Research Infrastructures in the Environmental sector



EMSO ERIC essential scientific objectives are to observe, in real time and in the long term, key environmental parameters related to the interaction between the geosphere, the biosphere and the hydrosphere.

EMSO facilities require, in the medium and long term, constant technological interventions and enhancement; EMSO members are committed to ensure the assistance of European oceanographic vessels.

### **Research Infrastructure Challenges**



### To fulfil European societal scientific demands targeted in the EU's H2020 Blue Growth Strategy



Access HIGH QUALITY MARINE ENVIRONMENTAL DATA

# Mutual Topics of interest EMSO ERIC / EuroGOOS- Potential collaboration

- Coordinate activities in operational oceanography with the integration of EMSO ERIC in **EuroGOOS Task Teams**
- Support and contribute to the development of a European Ocean Observing System (EOOS)
- Coordinate activities to contribute to the development of the sustained in-situ component of the **Copernicus Marine Service.**
- Coordinate observing data procedures and services, including **data quality control** and data management of operational oceanography.
- Joint programs and actions common to their respective areas of interest.
- Strategic Liaison Groups from ENVRI ERIC'S (EuroArgo, EMSO, IOS, etc.) Set up for EOSC. The governance model should conform to the EC staff working document on "Implementation roadmap for the European framework of open scientific governance"

# **PHASE APPROACH**

#### PHASE 1. COLLECTING INFORMATION



REGIONAL FACILITIES **RESOURCES** Infrastructures description:

- Expertise
- Data
- Engineering
- Technologies
- HR (Human Resources)



#### REGIONAL FACILITIES **NEEDS**

- RF needs
- Type of Users
- User's needs
- Gaps in relation with Users needs

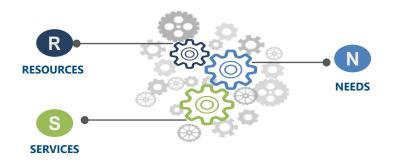


#### REGIONAL FACILITIES SERVICES

- Already working
- Planned

#### SURVEY ON THE OBSERVING CAPABILITIES, POLICIES, GOALS

#### **PHASE 2. PROCESSING INFORMATION**



#### EXAMINING THE EXISTING CAPABILITIES IDENTIFYING VALUES AND GAPS



### **MAPPING** PROCESSING INFORMATION ANALYSIS AND SYNTHESIS – MAPS

#### LINKING SPATIAL INFORMATION WITH INFORMATION RELATED TO DIFFERENT ACTIVITIES OF THE NODES




		MSFD Region	North-east Atlantic	North-east Atlantic	North-east Atlantic	North-east Atlantic	North-east Atlantic	North-east Atlantic	Mediterranean Sea	Mediterranean Sea
		MSFD subregion	Macronesia	Macronesia		Biscay and Iberian	Celtic Seas	Celtic Seas	Western Mediterranean	Western Mediterranean
			EMSO- Azores	ESTOC - (based on FixO3)	Porcupine Abyssal Plain	Iberian Margin	EMSO- Smart Bay	Molene	Ligurian Sea W1-M3A	Ligurian Sea Dyfamed Mooring
		Facility type	Node	Node	Node	Node	Test site	Test site	Node	Node
		Latitude (decimal degrees)	37,29	29,167	49	37	53,227	48,401	43,79	43,41666667
green = EOV		Longitude (decimal degrees)	-32,27	-15,5	-16,5	-10	-9,266	-4,9	9,19	7,9
Scientific discipline	Location in water column	Parameter								
Meteorology	Air	Wave data (EOV = sea state)								
Biogeochemistry	Surface waters (0-100 m)	СТD								
Biogeochemistry	Surface waters (0-100 m)	Oxygen								
Biogeochemistry	Surface waters (0-100 m)	Nutrients								
Physical Oceanography	Water column (below 100 m)	СТD								
Biogeochemistry	Water column (below 100 m)	Oxygen								
Biogeochemistry	Water column (below 100 m)	Particle flux								
Physical Oceanography	Seabed	СТD								
Biogeochemistry	Seabed	CO2								
Biogeochemistry	Seabed	Oxygen								
Physical Oceanography	Seabed	Currents								

### **ENGINEERING** developments

### EGIM measurements:

- Temperature
- Conductivity
- Pressure
- Dissolved O<sub>2</sub>
- Turbidity
- Ocean currents
- Passive acoustics



The development of EGIM is an example of the engineering services that EMSO can provide.



# **EMSO ERIC LINKS WITH**

A

**PROJECTS** such as EMSODEV, COOP+,AtlantOS, NeXOS and JERICONEXT to exchange information and develop synergies on common issues (common forum for marine technology; metrology for marine sensors; carbon flux and climate change).

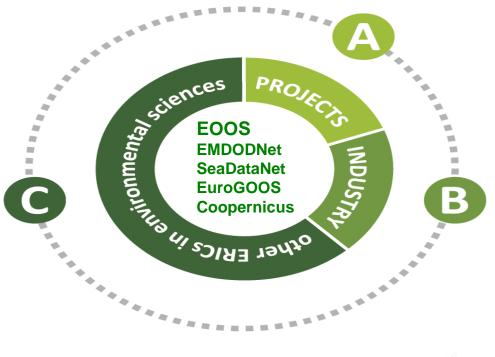
B

INDUSTRY to improve/develop the technology behind EMSO ERIC and to proffer the possibilities offered by the network. (use of EMSO ERIC nodes as test beds for industrial equipment, methods or services)



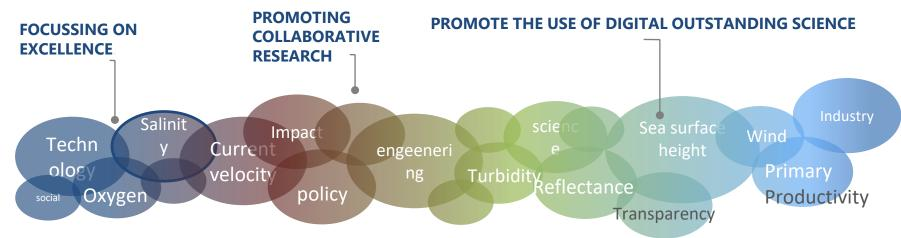
**INFRASTRUCTURES** such as

ENVIRONMENTAL ERICs in environmental sciences (e.g., ICOS, EURO-ARGO, LIFEWATCH,) and other world wide infrastructures (e.g., OOI, ONC, IMOS) to reach a global monitoring for marine environment. White paper OceanObs19





# **MAPPING** INTEGRATING & HARMONISING INFORMATION



#### **DELIVERING SERVICES:**

- Science
- Data
- Process
- Logistics/testing
- Innovation/Industry

#### IMPACT TO THE 9 FP & EUROPEAN SOCIETY DEMANDS

Common Fisheries Policy; Habitats Directive; Water Framework Directive; Maritime Spatial Planning Directive. EC Directorate General for Humanitarian Aid and Civil Protection





### **OBSERVING THE OCEAN TO SAVE THE EARTH**





## Thank you for your attention

The EMSO-Link project has received funding from the European Union's Horizon 2020 research and innovation programme under grant agreements N° 731036.

### www.emso-eu.org

